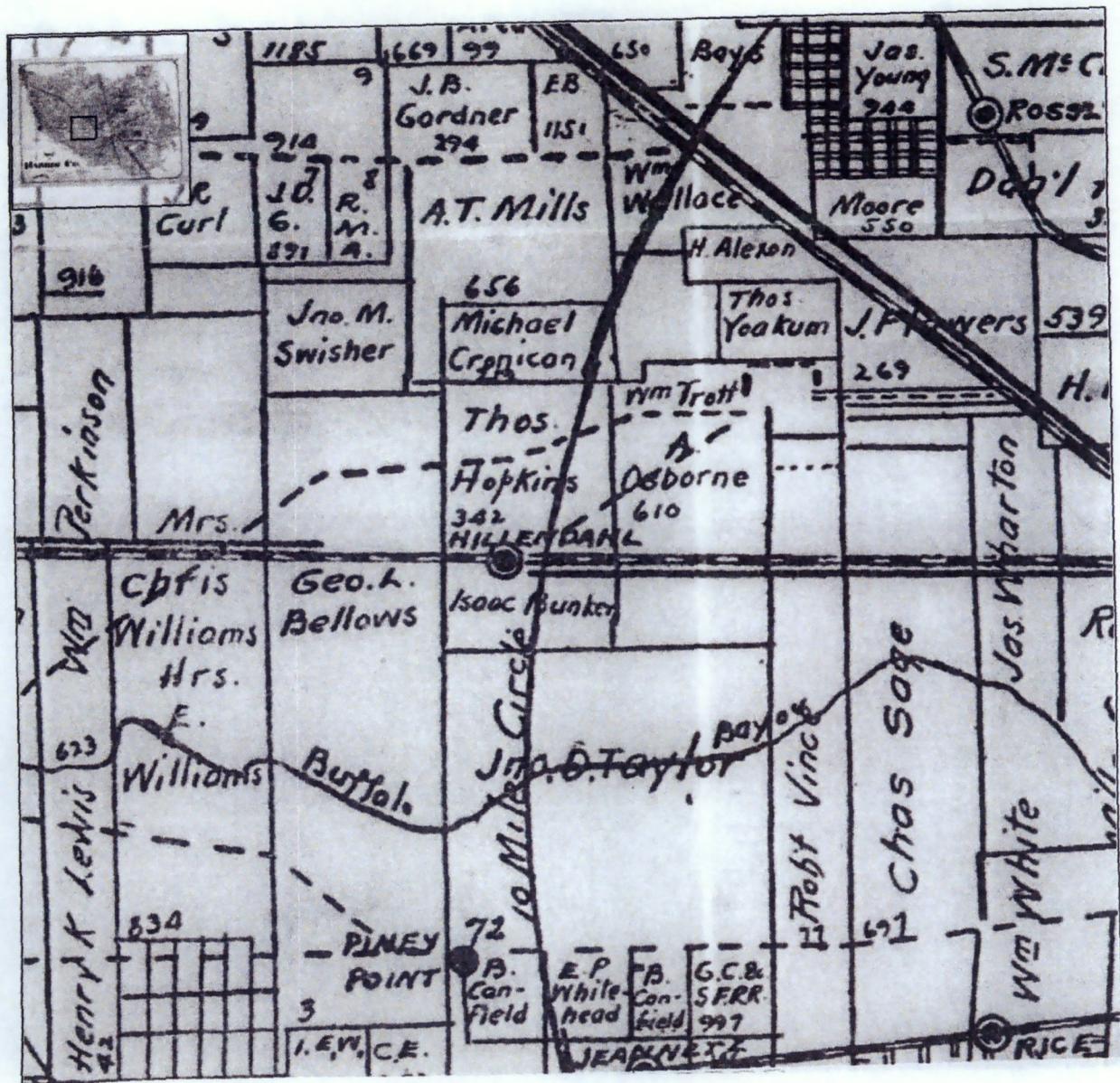
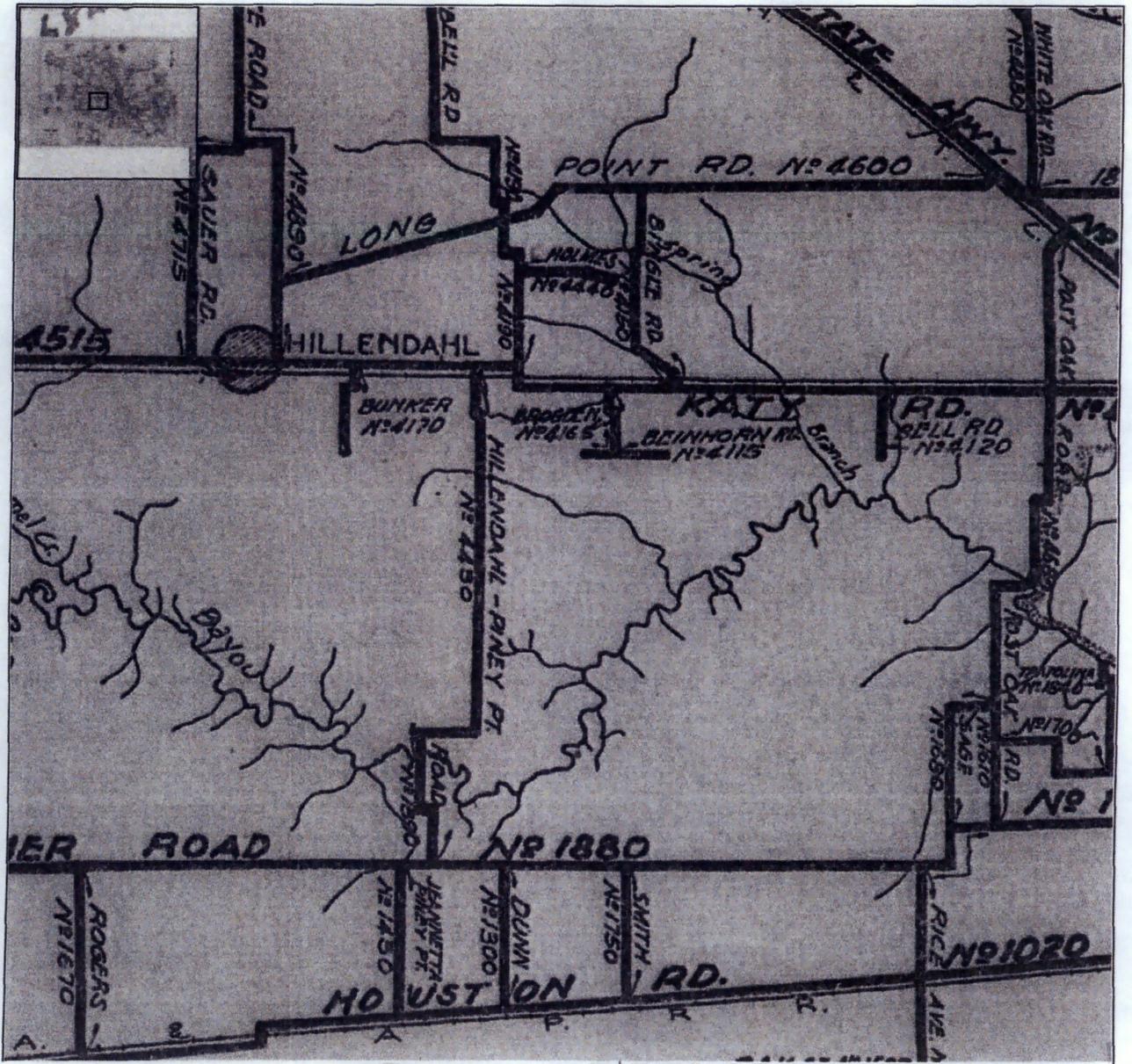


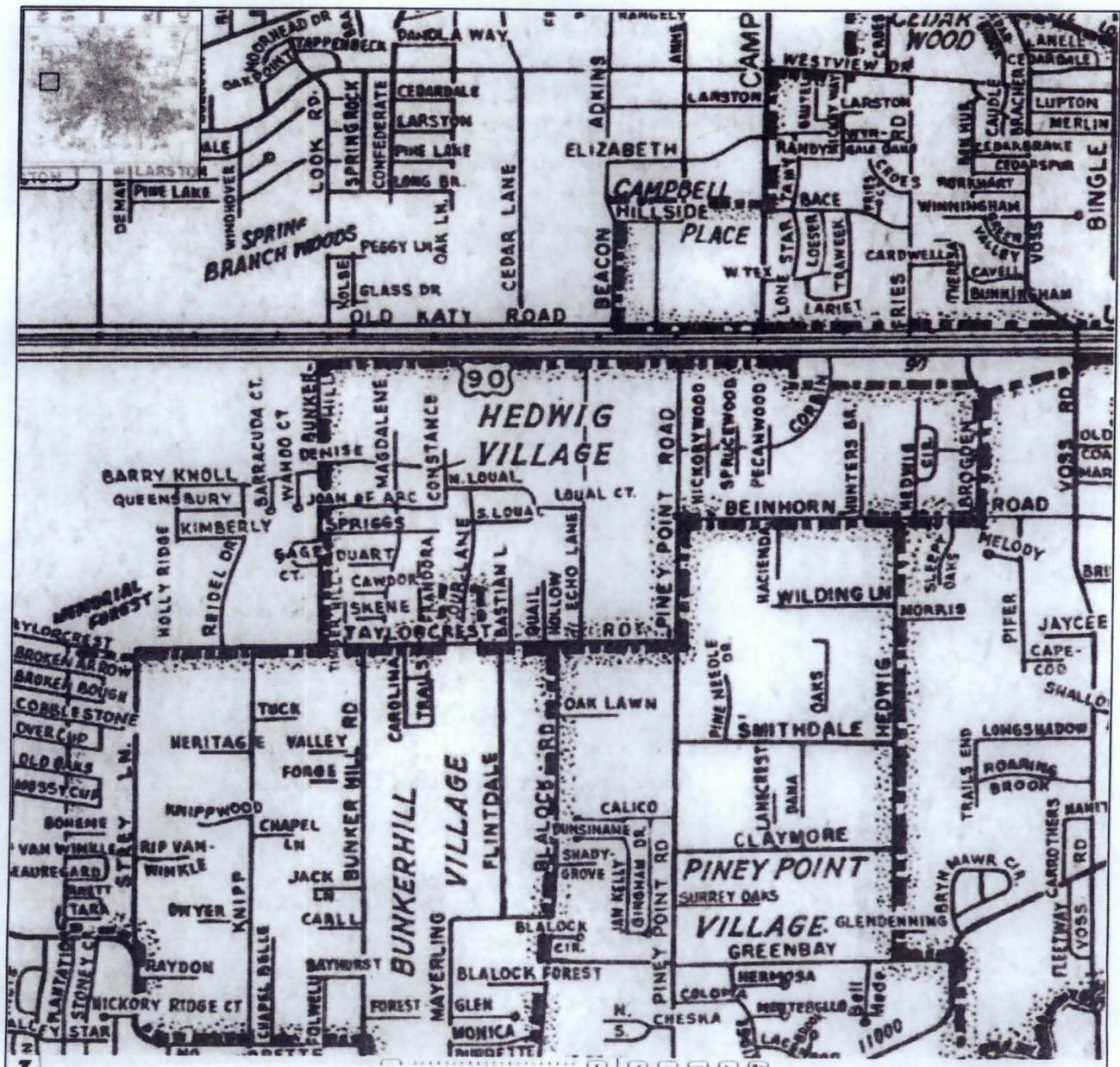
Map of Harris County (1903) (Enlarged on Memorial Villages) Source: [www.harriscountytexas.gov/archives](http://www.harriscountytexas.gov/archives)



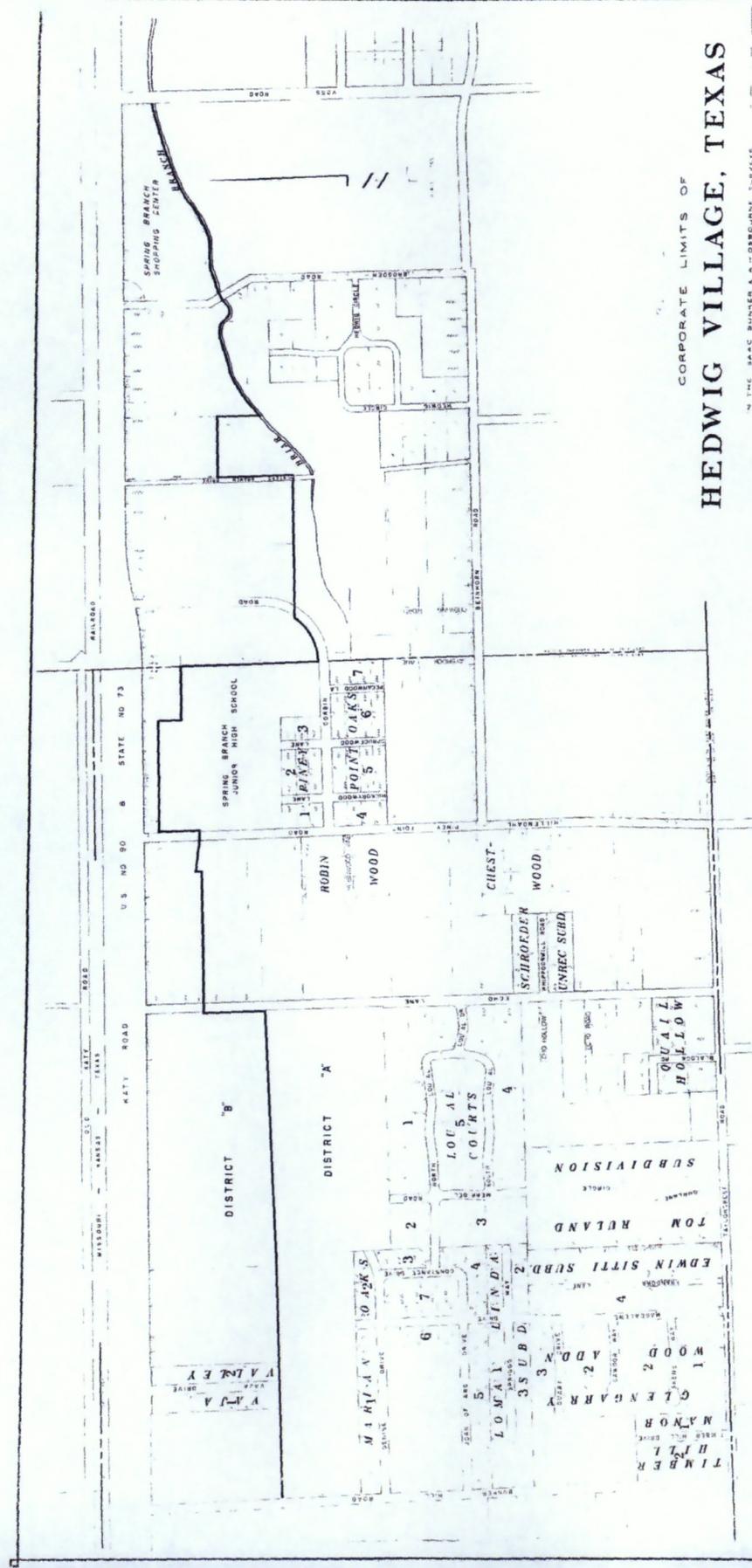
Pre 1911 (not dated) (Enlarged on Memorial Villages) Map that shows existing and proposed railroads, county roads and shell roads, communities and land abstracts. Ten mile circle is distance from Houston courthouse. Source: [www.harriscountytexas.gov/archives](http://www.harriscountytexas.gov/archives)



Official road map of Harris County (1928) (Enlarged on Memorial Villages). "Compiled under the joint supervision of the county auditor and county engineer from records approved by commissioner court". Source: [www.harriscountytexas.gov/archives](http://www.harriscountytexas.gov/archives)



Map of Harris County (1958) (Enlarged on Memorial Villages) Source: [www.harriscountytexas.gov/archives](http://www.harriscountytexas.gov/archives)



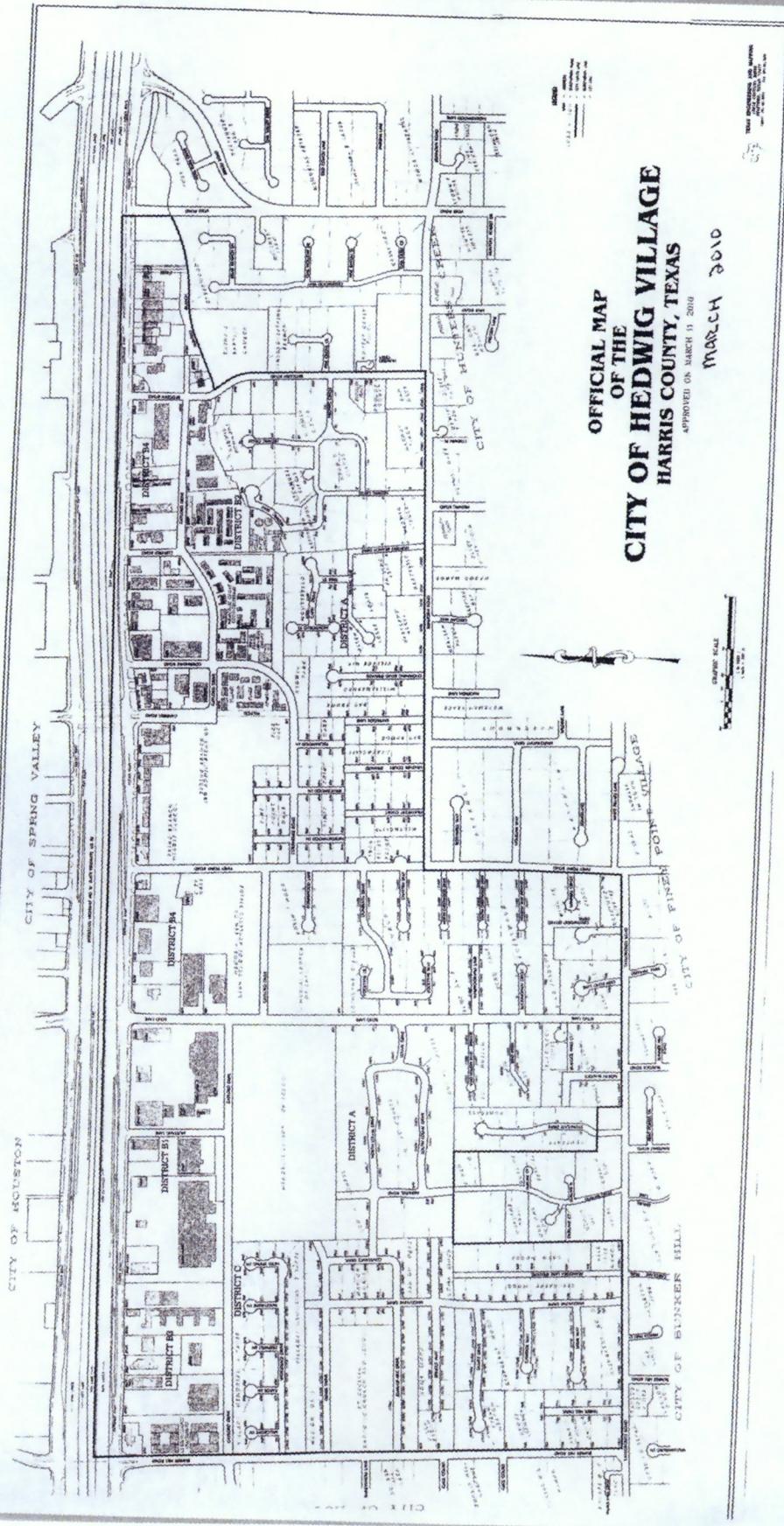
CORPORATE LIMITS OF  
**HEDWIG VILLAGE, TEXAS**

IN THE SAC BANNER AND OBSOLETE TOWNSHIP  
 HARRIS COUNTY, TEXAS

PLAT NO. 111  
**AUGUST 1960**

STONEY DRUMMOND  
 COUNTY CLERK  
 HARRIS COUNTY, TEXAS





**OFFICIAL MAP  
OF THE  
CITY OF HEDWIG VILLAGE  
HARRIS COUNTY, TEXAS**

APPROVED ON MARCH 13 2010  
MARCH 2010



LEGEND  
STREET  
ALLEY  
...

THESE DISTRICTS ARE SUBJECT TO THE CITY OF HEDWIG VILLAGE, TEXAS, AND ARE NOT TO BE USED FOR ANY OTHER PURPOSE.



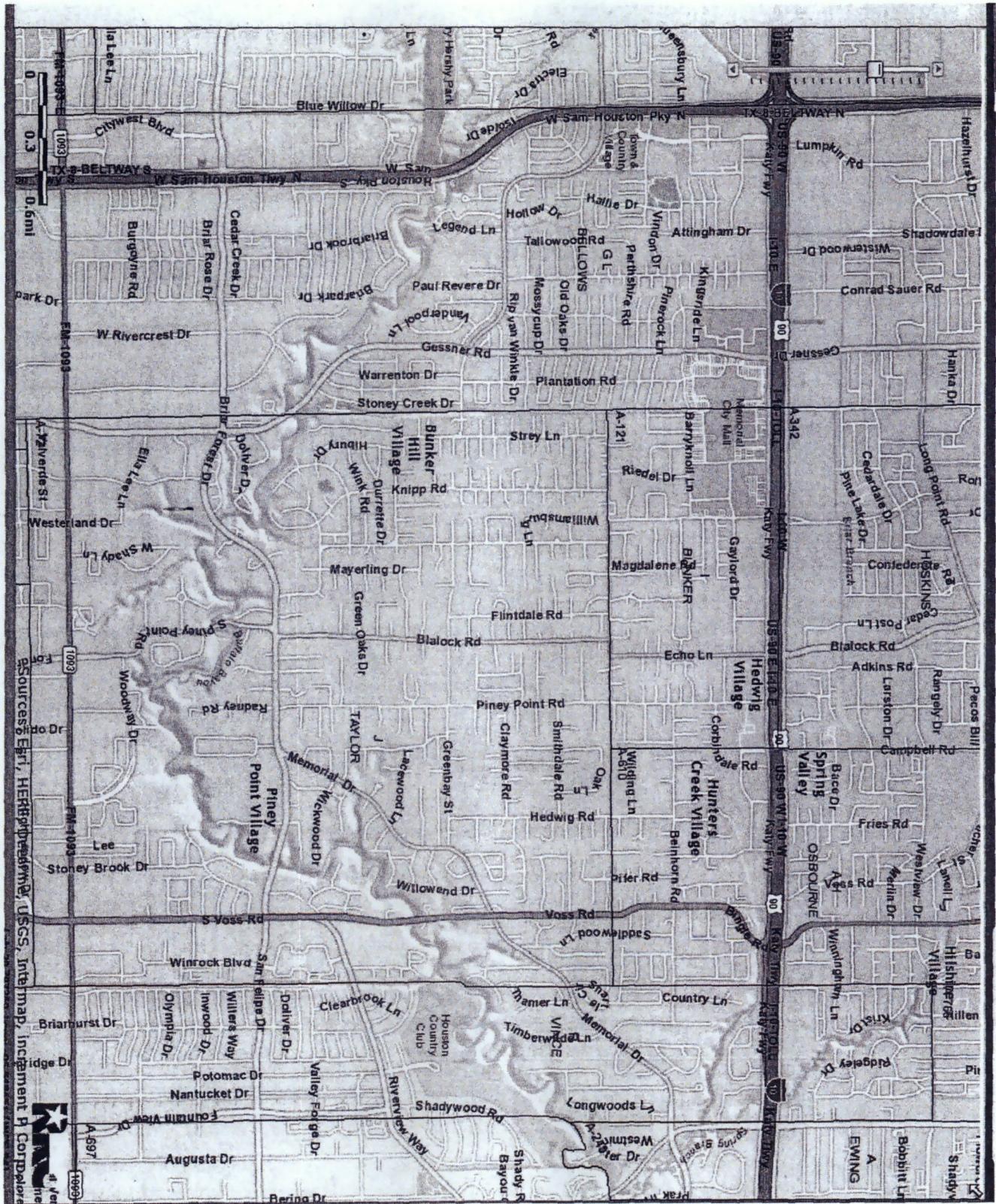
Survey for A.H. Osbourne situated on the north  
 side of Taylor's town about two miles from Spring Valley  
 Buffalo Springs about two miles from Piney Point it being the land  
 to which he is entitled to by virtue of certificate No. 226 issued by the board of commissioners  
 for the county of Harrison. Beginning at 1/4 Taylor's northeast corner thence west with his  
 line to a pine 20 rods down in a track of timber along a gully in a prairie 3 post and  
 brace south 17 1/2 rods thence north 400 rods to a stake in prairie 200 rods north  
 of a branch of a pine marked on its south bank at a line tree thence east 2083 rods  
 to a stake in prairie thence south 400 rods to the beginning containing one third of a league  
 of land & labor of which is made the balance pasture land of survey March 22/1838  
 Wm. H. & John H. Hays }  
 Surveyors }

This More Survey Reviewed and Certified  
 for the 9th day of July A.D. 1838 by  


1/4 sec. 22 @ 300 1800  
 2 1/2 farms pasture @ 200 500  
 5

Survey of land for A.H. Osbourne. This land is currently in Hedwig Village, Piney Point Spring Valley

Source: [www.GLO.Texas.gov/history/archives/land-grants](http://www.GLO.Texas.gov/history/archives/land-grants)



MAP OF HARRIS COUNTY (ENLARGED ON MEMORIAL VILLAGES) WITH BOUNDARY PLATS OF ORIGINAL LAND GRANT RECIPIENTS. SOURCE: WWW.RRE.STATE.TX.US